2010 Air Installations Compatible Use Zones (AICUZ) Study Map Revisions

TERMINOLOGY

AICUZ – Air Installations Compatible Use Zones

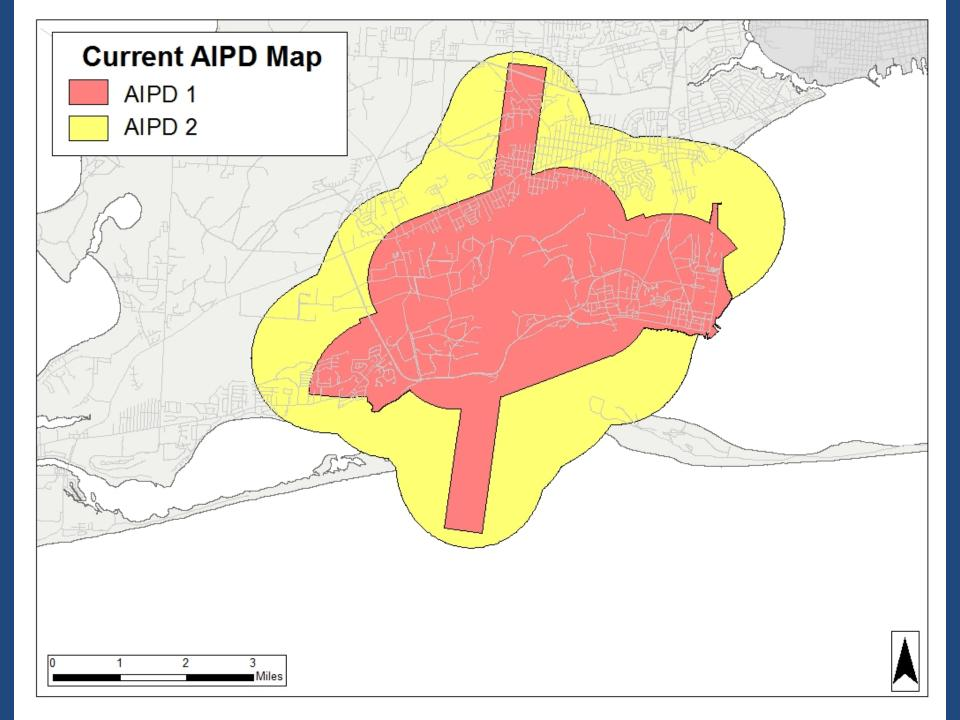
APZ – Accident Potential Zone (APZ-1 & APZ-2)

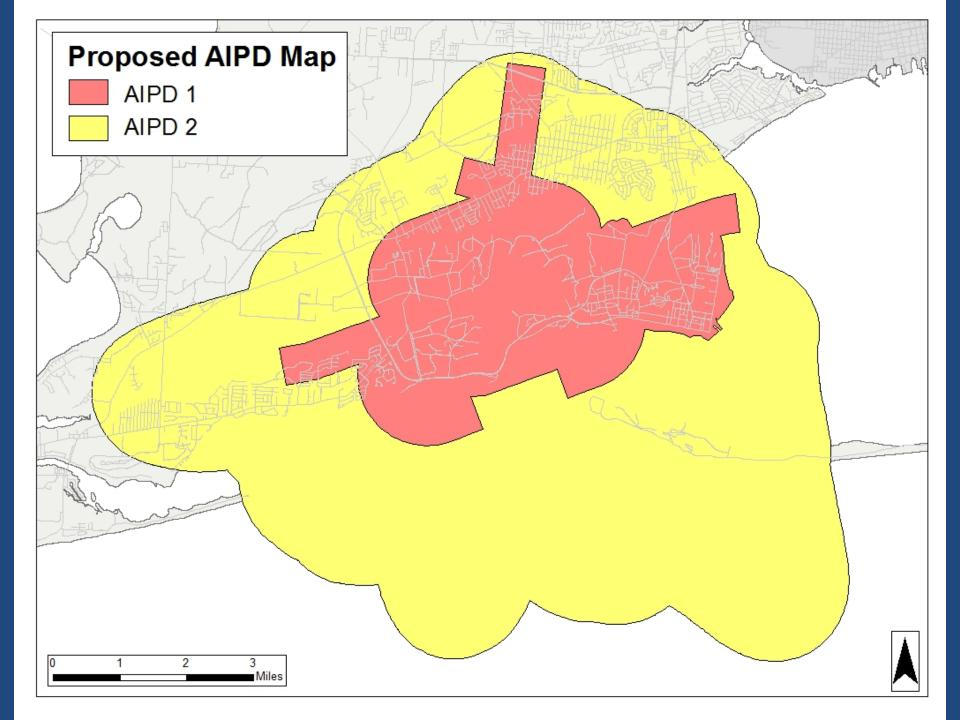
AIPD - Airfield Influence Planning District

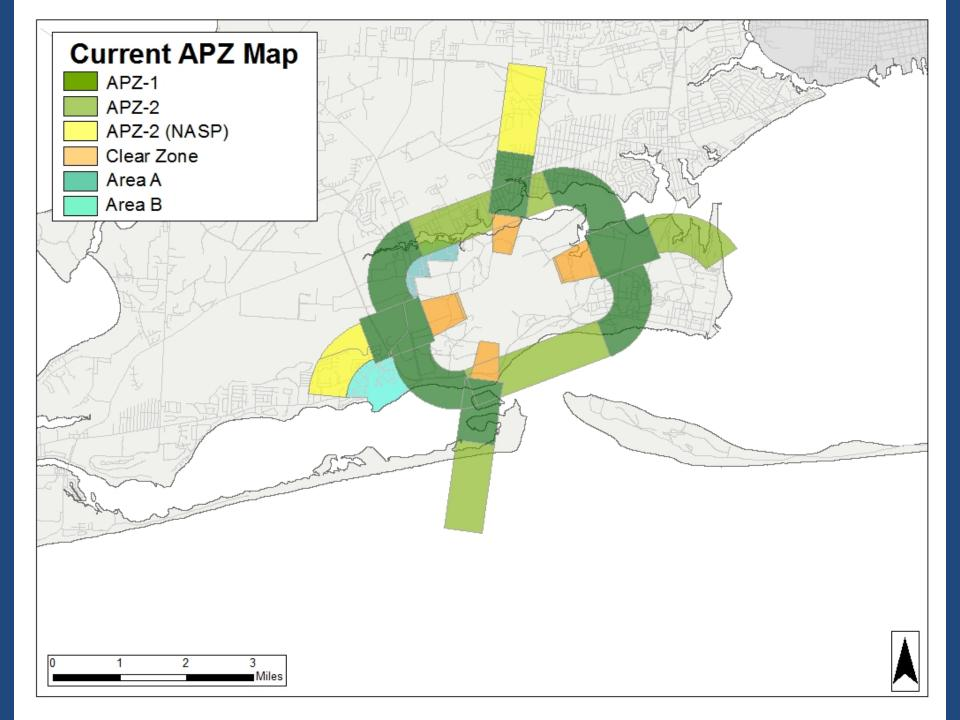
JLUS - Joint Land Use Study

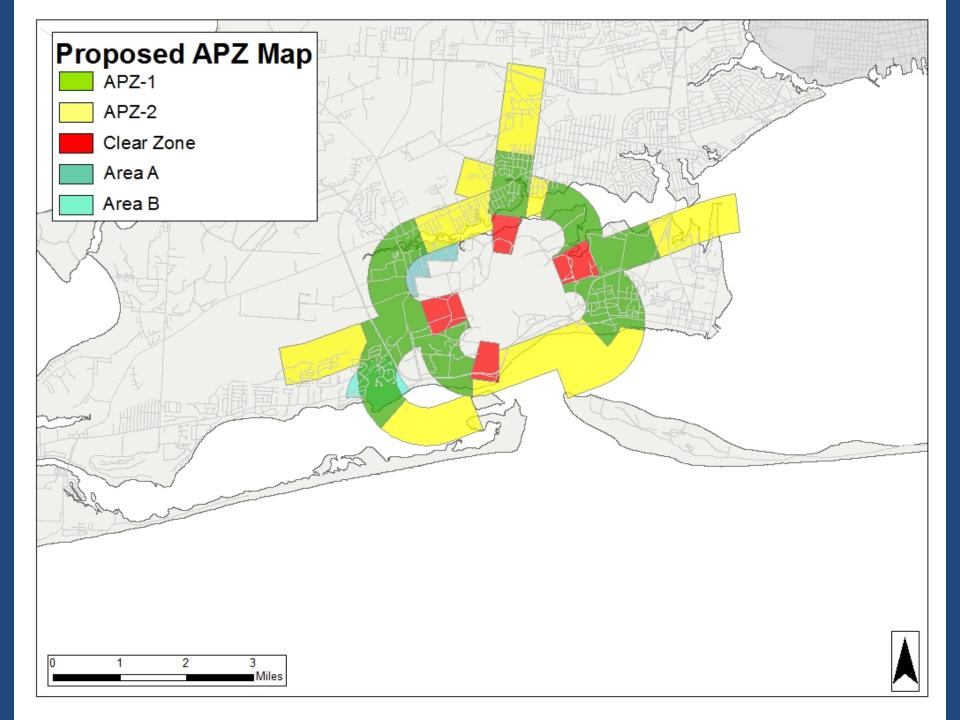
Clear Zones – No new residential density

Special Areas A& B - areas of special concern outside the APZs but close enough to affect airfield operations









LAND DEVELOPMENT CODE DENSITY RESTRICTIONS

Residential density is limited by the applicable zone or area with the AIPD according to:

Clear zones: Allowed no residential density except vested single-family dwellings on existing lots of record.

Area A: Allowed no residential density except vested single-family dwellings on existing lots of record.

Accident Potential Zone 1: Areas designated as APZ-1 and aligned with airfield runways are allowed no residential density except vested single-family dwellings on existing lots of record. All other APZ-1 areas are limited to one dwelling unit per 2.5 acres.

Accident Potential Zone 2: Areas designated as APZ-2 and aligned with airfield runways are limited to two dwelling units per acre. All other APZ-2 areas are limited to three dwelling units per acre.

Area B: Limited to three dwelling units per acre and only subject to the minimum lot area of the applicable zoning district.